

Square 695 ZONING DESIGN REVIEW PRESENTATION FOR ZONING COMMISSION REVIEW UNDER THE M AND SOUTH

FOR ZONING COMMISSION REVIEW UNDER THE M AND SOUTH CAPITOL STREET SUB-AREA

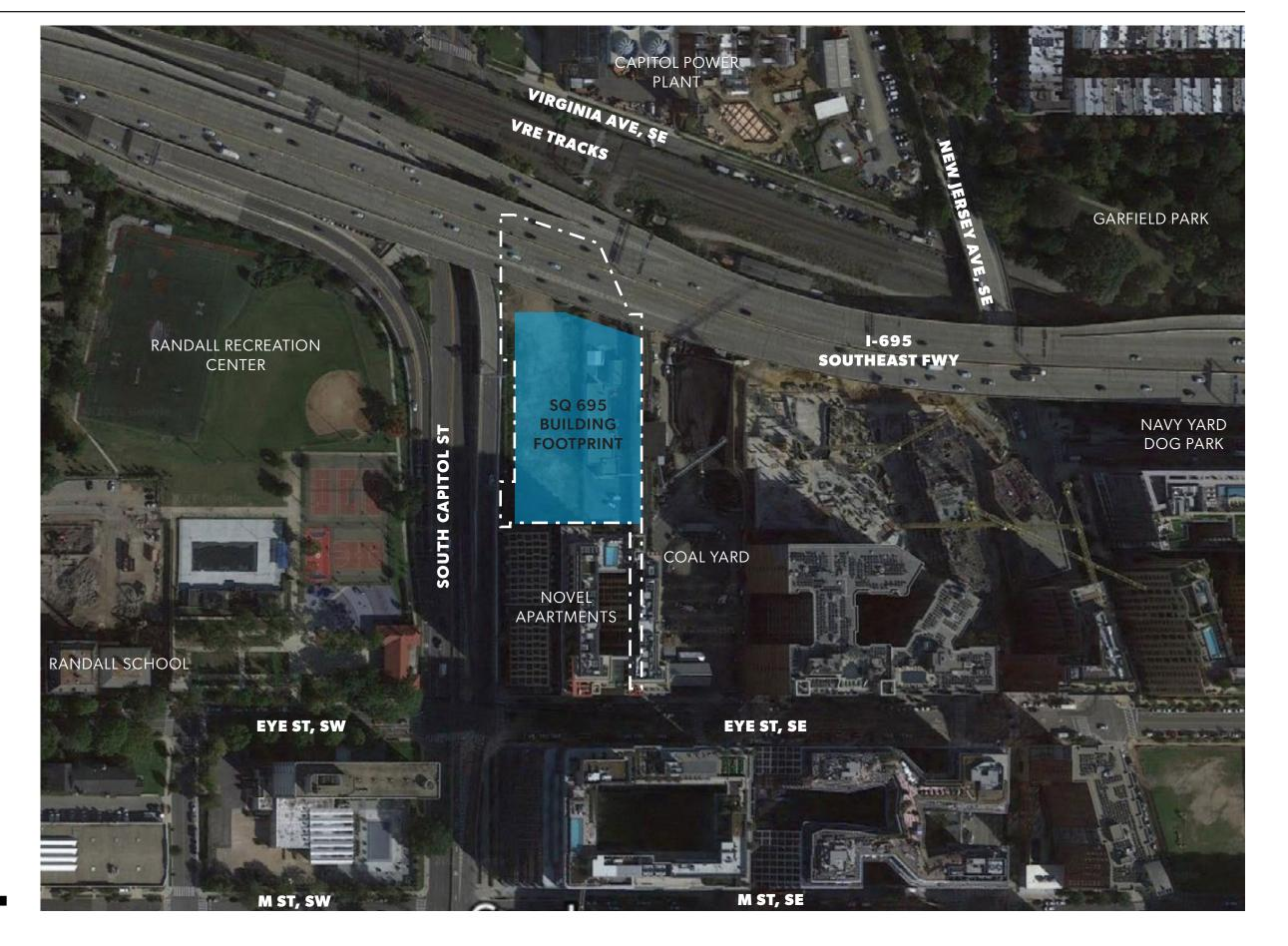


PREPARED FOR **DC ZONING COMMISSION**

PREPARED BY **WC SMITH**

WITH THE ASSISTANCE OF STUDIOS ARCHITECTURE PARKER RODRIGUEZ VIKA CAPITOL GOROVE SLADE HOLLAND & KNIGHT SITE ANALYSIS








SITE ANALYSIS CONTEXT PHOTOS



EYE ST, SE

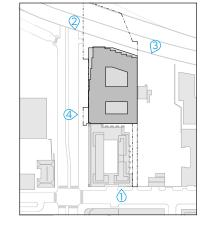


I-695 FREEWAY LOOKING SOUTH




I-695 FREEWAY LOOKING SOUTH ON S. CAPITOL ST





SOUTH CAPITOL ST LOOKING EAST

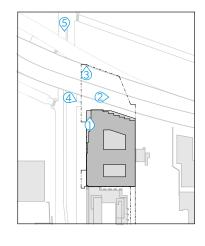
SITE ANALYSIS








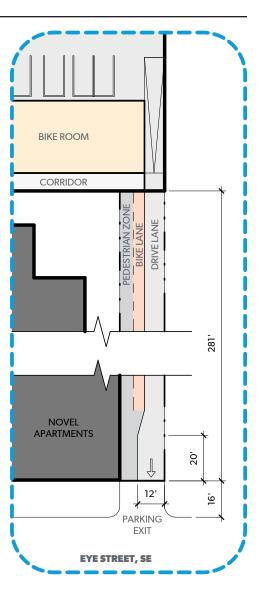


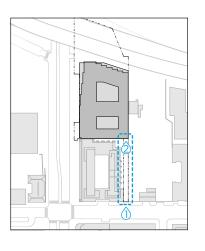


DECEMBER 09, 2021









DEVELOPMENT SUMMARY

SQUARE: 0695

SITE ANALYSIS

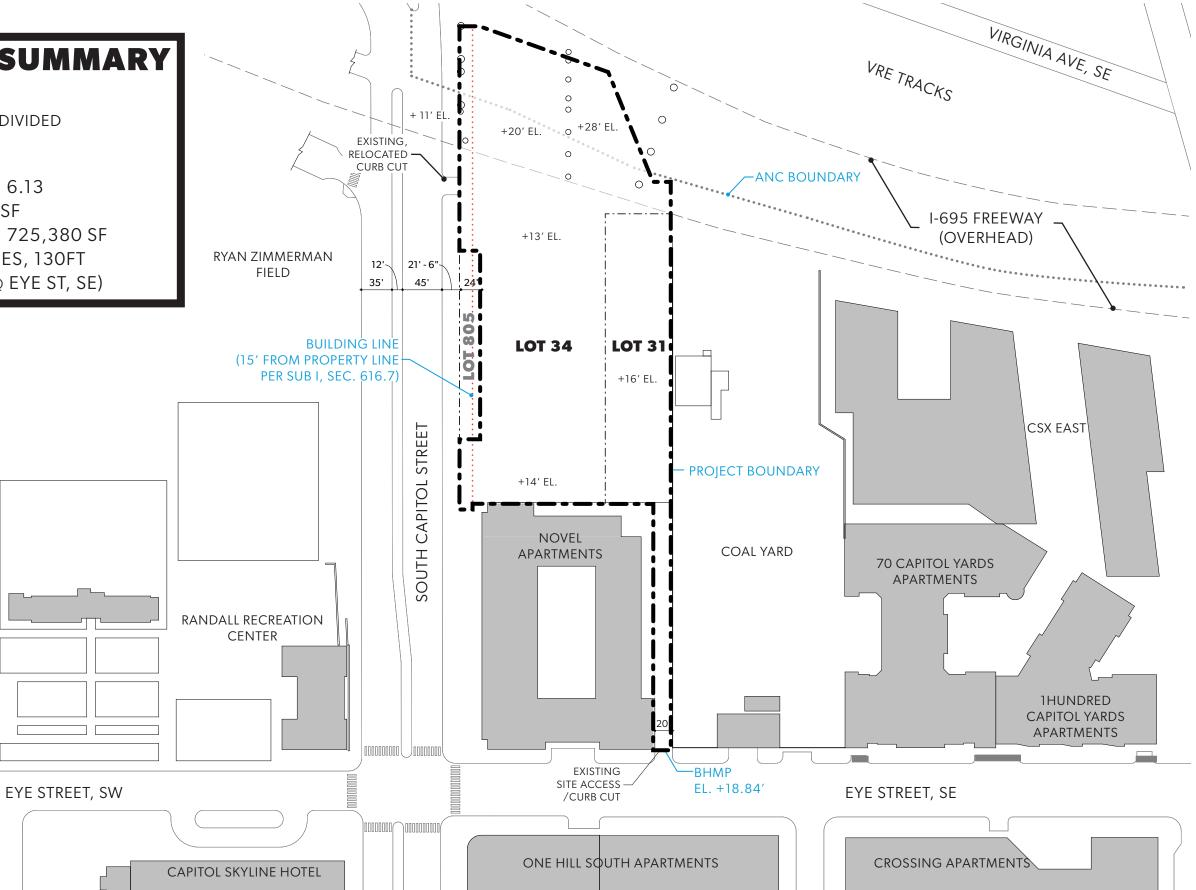
LOT(S): 0031, 0034 TO BE SUBDIVIDED

EXISTING ZONING: D-5

PROPOSED FAR: APPROX. 6.13 COMB. LOT AREA: 118,364 SF

PROPOSED GFA: APPROX. 725,380 SF PROPOSED HGT.: 13 STORIES, 130FT

(BHMP @ EYE ST, SE)





STUDIOS architecture

wcsmith

NOTE: THIS PLAN INCORPORATES DDOT'S PROPOSED PRELIMINARY (30%) DESIGN "PAVING AND GRADING PLAN SOUTH CAPITOL STREET"



PEDESTRIAN AND BICYCLE CIRCULATION

IMAGE A - EXISTING INTERSECTION NORTH OF SITE



IMAGE B - EXISTING & FUTURE INTERSECTION

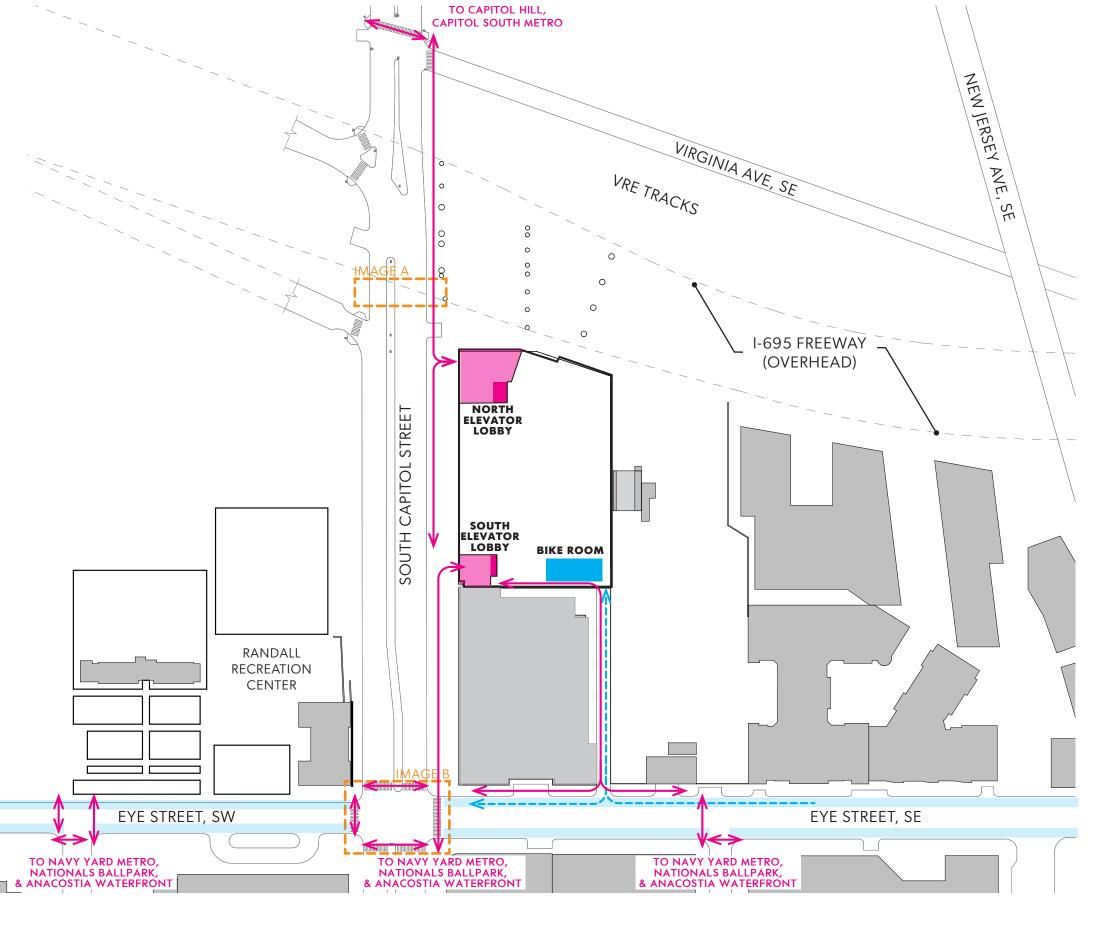


SITE ANALYSIS

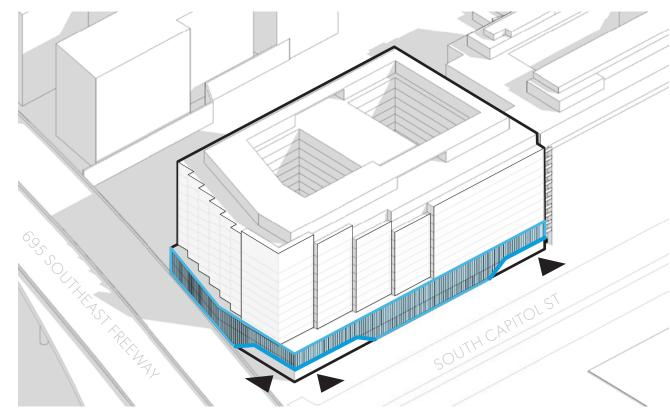




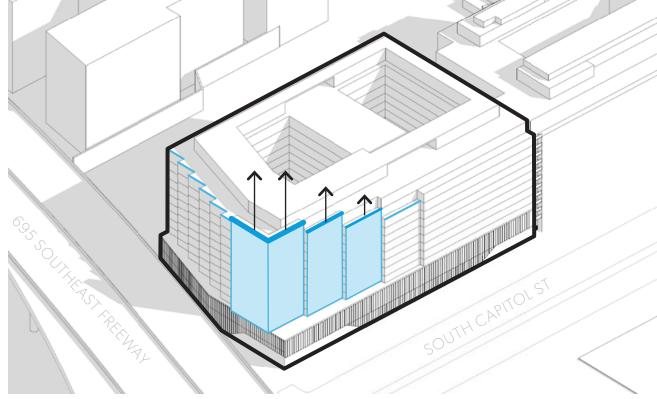
NOTE: THIS PLAN INCORPORATES DDOT'S PROPOSED PRELIMINARY (30%) DESIGN "PAVING AND GRADING PLAN SOUTH CAPITOL STREET"



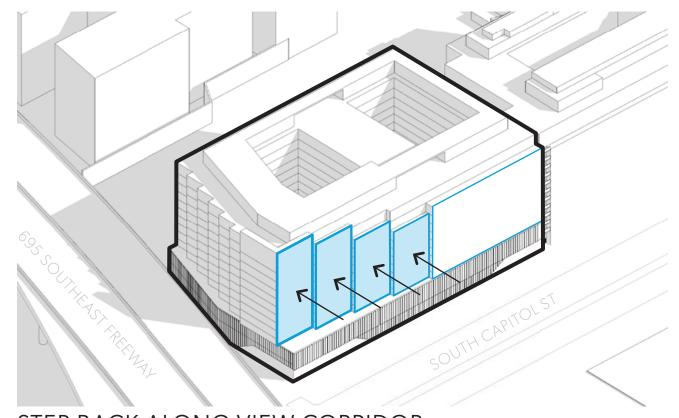
DESIGN DIAGRAMS




UNIFIED SCULPTURAL GESTURE AT BASE







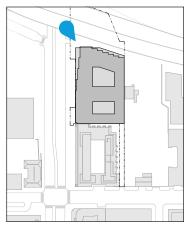
STEP BACK ALONG VIEW CORRIDOR



VERTICAL TOWER FACADE ARTICULATION

SQUARE 695

NOTE: STREETSCAPE & LAND-SCAPE ON THIS PAGE ARE CONCEPTUAL AND SHOWN FOR REFERENCE ONLY. REFER TO LANDSCAPE DRAWINGS.



DECEMBER 09, 2021

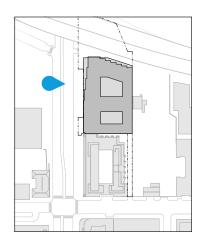
DECEMBER 09, 2021

SQUARE 695 VIEW 2 - ELEVATION ON SOUTH CAPITOL ST



NOTE: STREETSCAPE & LAND-SCAPE ON THIS PAGE ARE CONCEPTUAL AND SHOWN FOR REFERENCE ONLY. REFER TO LANDSCAPE DRAWINGS.

10

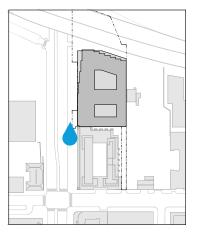


VIEW 3 - PEDESTRIAN EXPERIENCE FROM SOUTH CAPITOL ST



NOTE: STREETSCAPE & LAND-SCAPE ON THIS PAGE ARE CONCEPTUAL AND SHOWN FOR REFERENCE ONLY. REFER TO LANDSCAPE DRAWINGS.

11

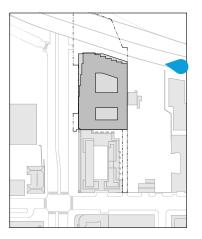


VIEW 4 - WESTBOUND FROM I-695



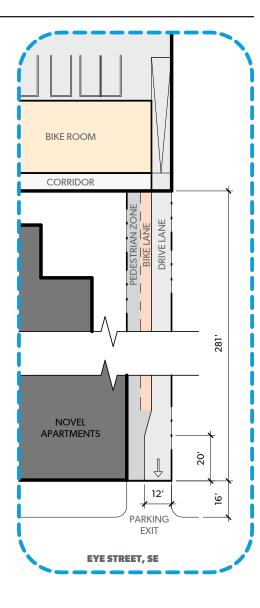
NOTE: STREETSCAPE & LAND-SCAPE ON THIS PAGE ARE CONCEPTUAL AND SHOWN FOR REFERENCE ONLY. REFER TO LANDSCAPE DRAWINGS.

12

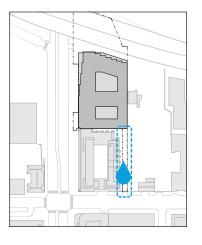


SQUARE 695 VIEW 5 - SITE ACCESS FROM EYE ST, SE





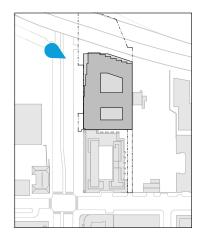
NOTE: STREETSCAPE & LAND-SCAPE ON THIS PAGE ARE CONCEPTUAL AND SHOWN FOR REFERENCE ONLY. REFER TO LANDSCAPE DRAWINGS.

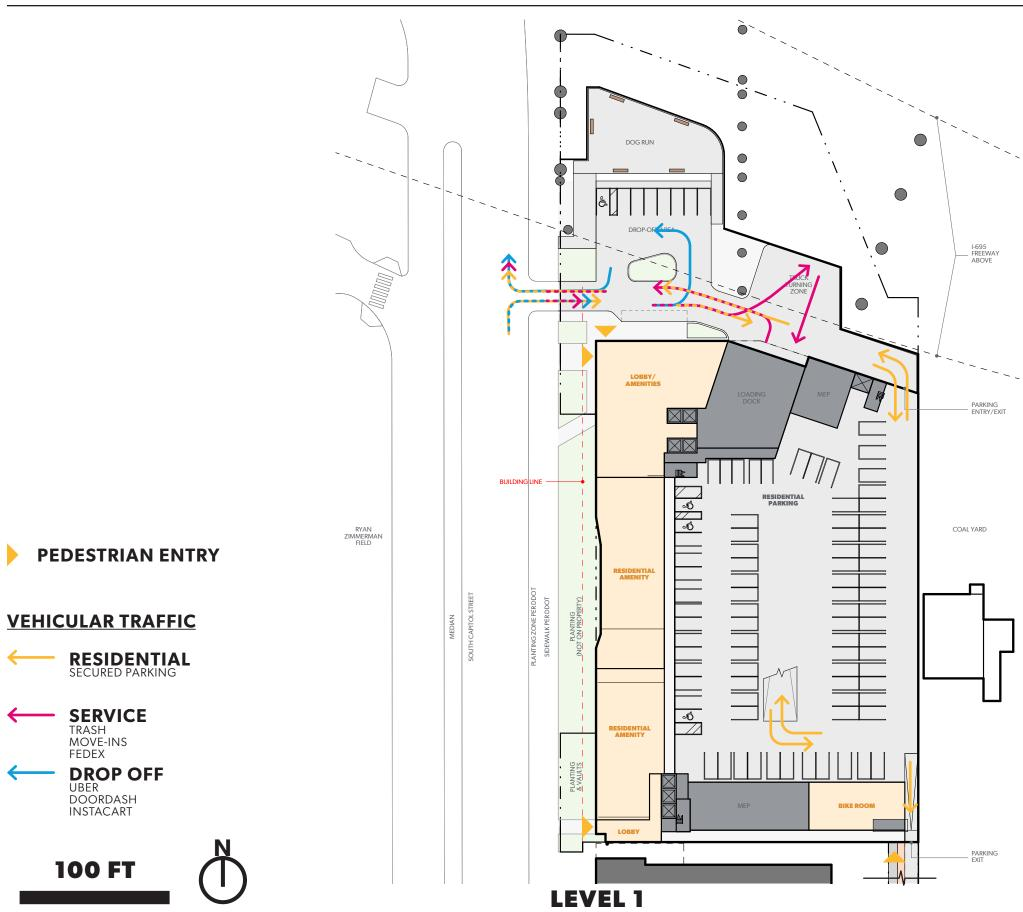


SQUARE 695



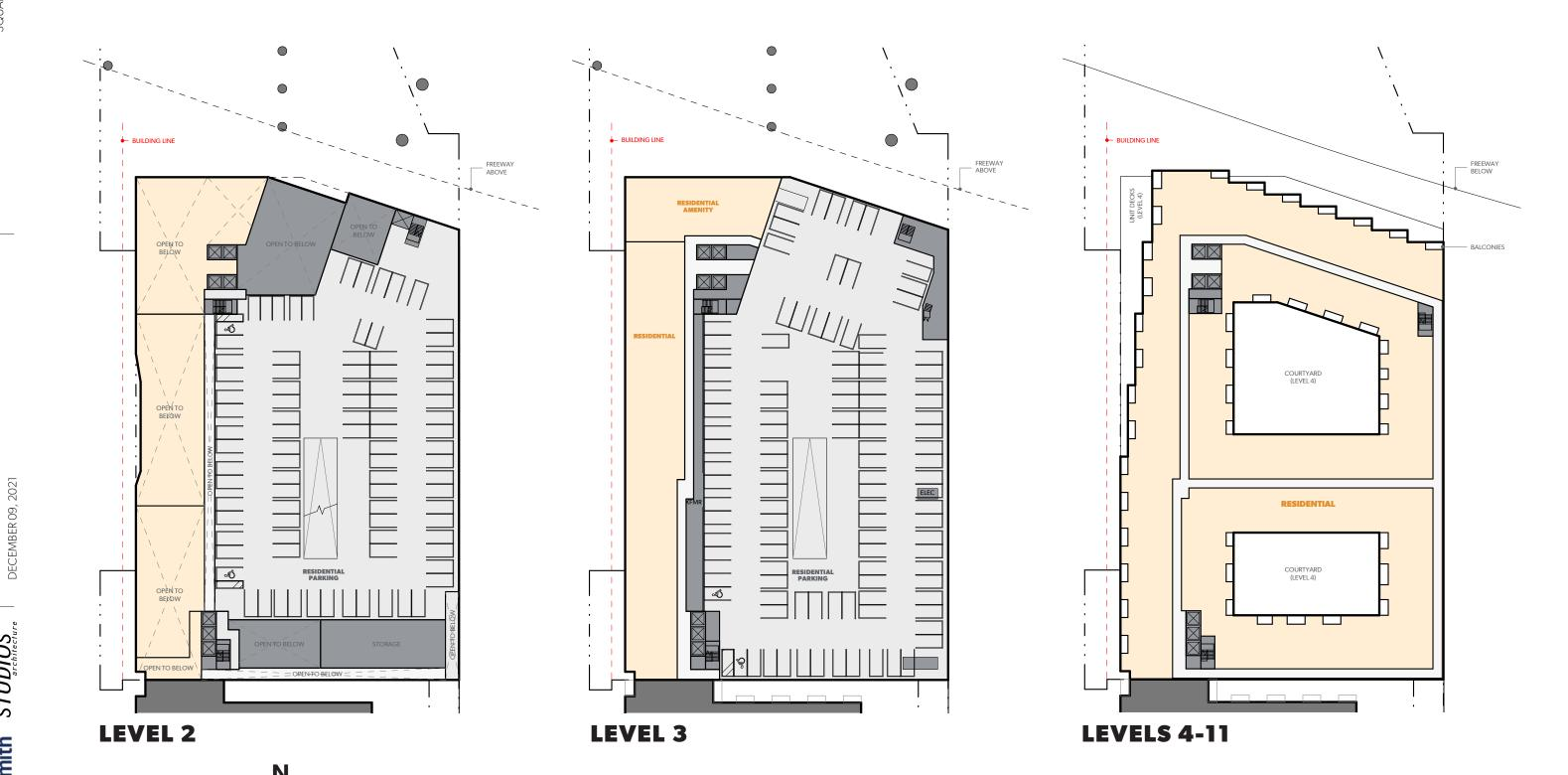
NOTE: STREETSCAPE & LAND-SCAPE ON THIS PAGE ARE CONCEPTUAL AND SHOWN FOR REFERENCE ONLY. REFER TO LANDSCAPE DRAWINGS.

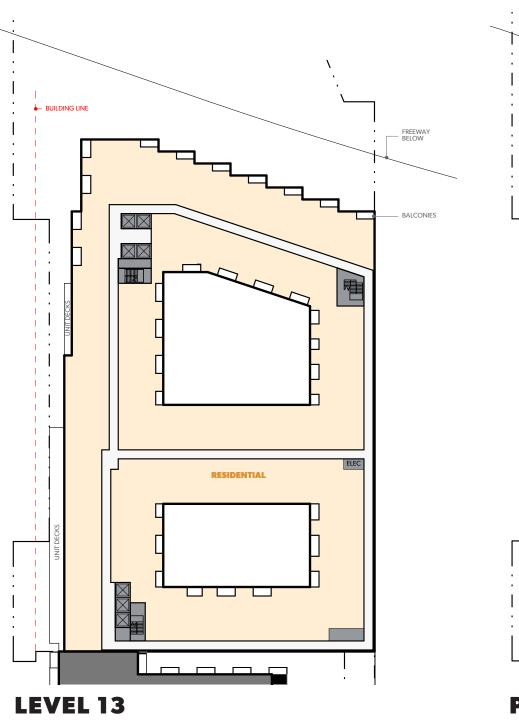


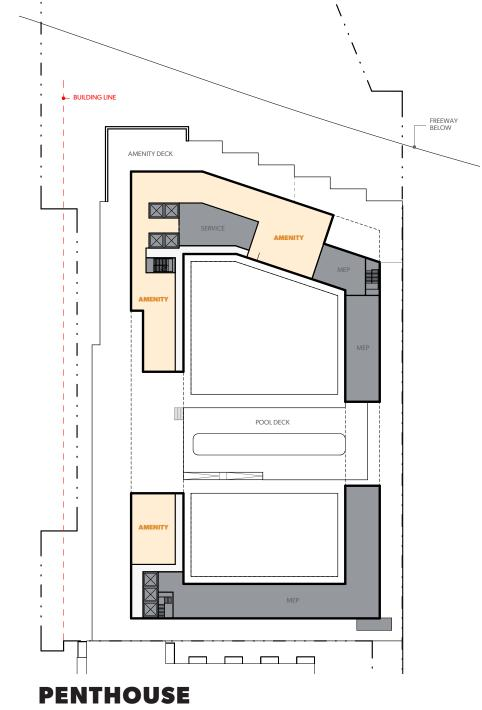




100 FT







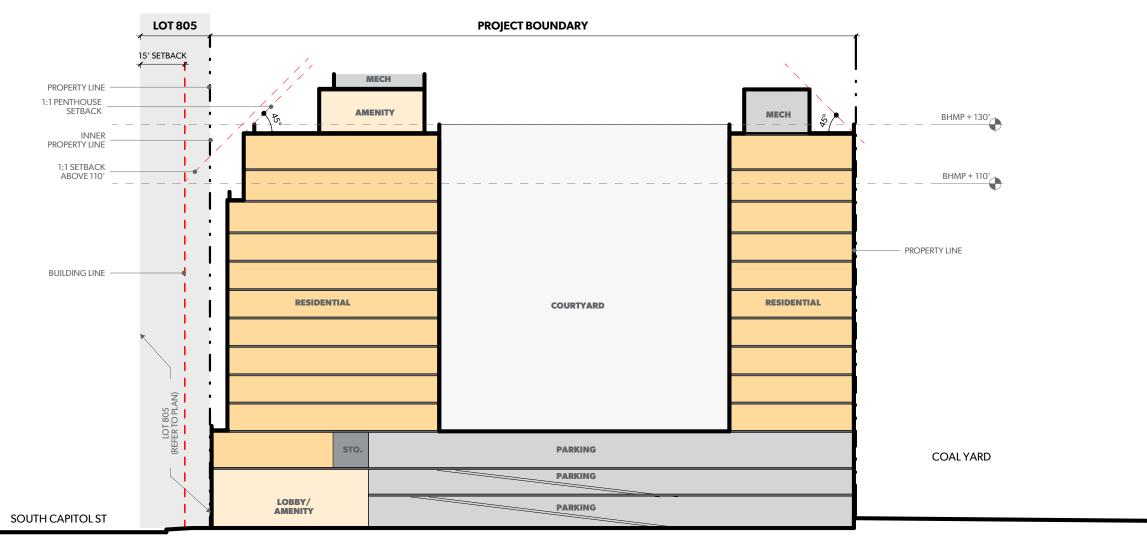
100 FT



DECEMBER 09, 2021

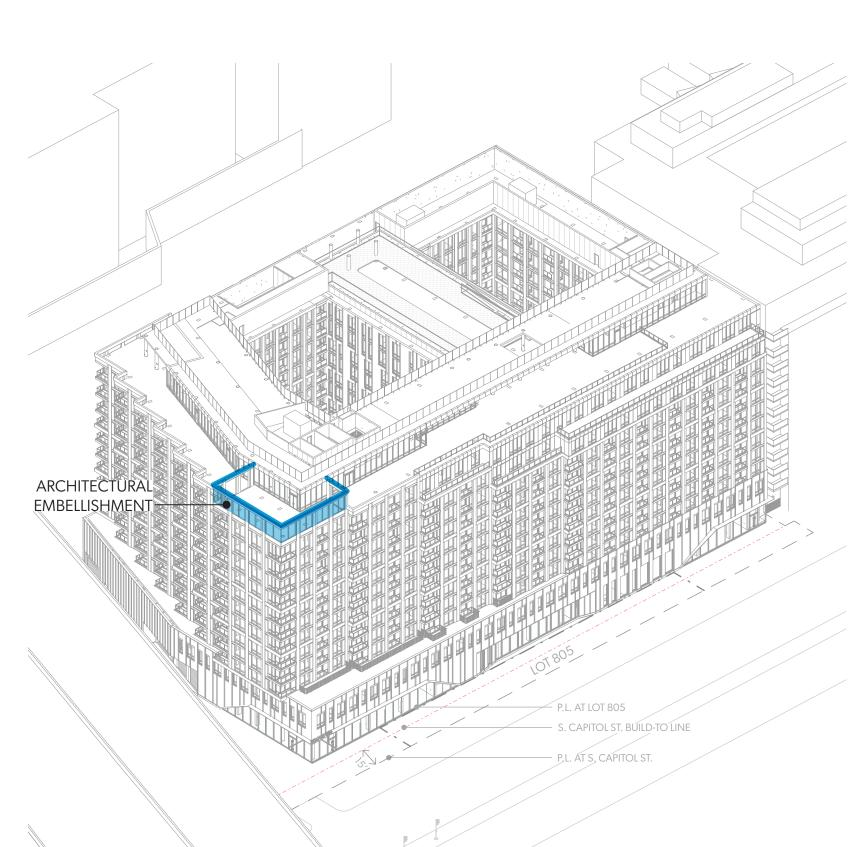
BUILDING SECTION

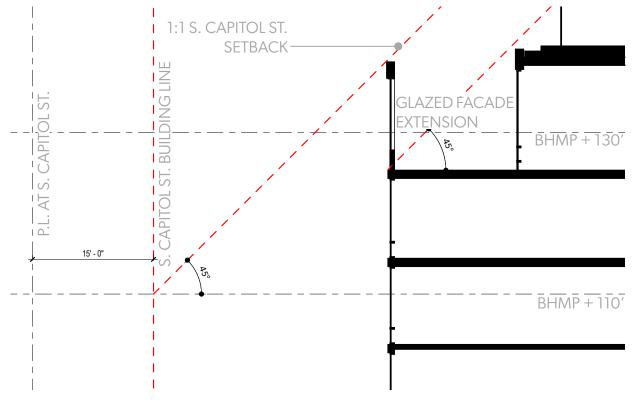
EAST/WEST SECTION - AT LOT 805



ARCHITECTURAL EMBELLISHMENT


AXON DIAGRAM







1. BRICK AT PODIUM



6. GLASS RAILINGS




2. BRICK AT TOWER



7. PAINTED METAL PANEL






8. DARK GREY LOUVERS







9. METAL PANEL